



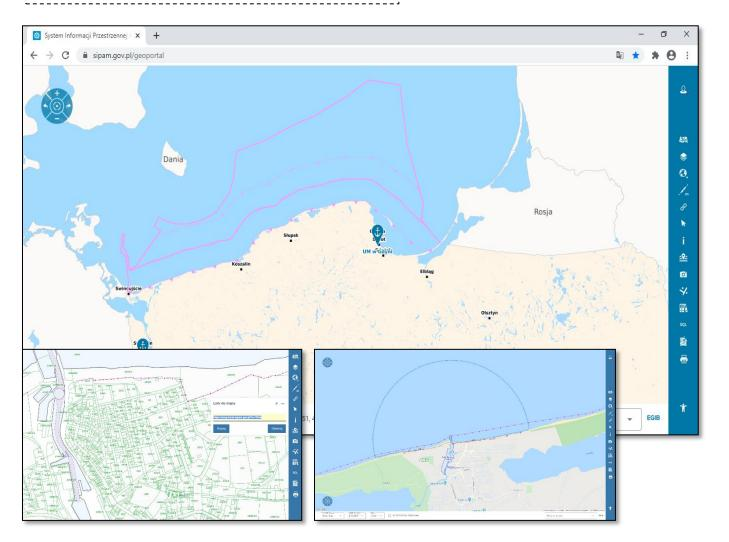


Ministry of Maritime Economy and Inland Navigation



SIPAM

### https://sipam.gov.pl



#### ➢ 34th layers

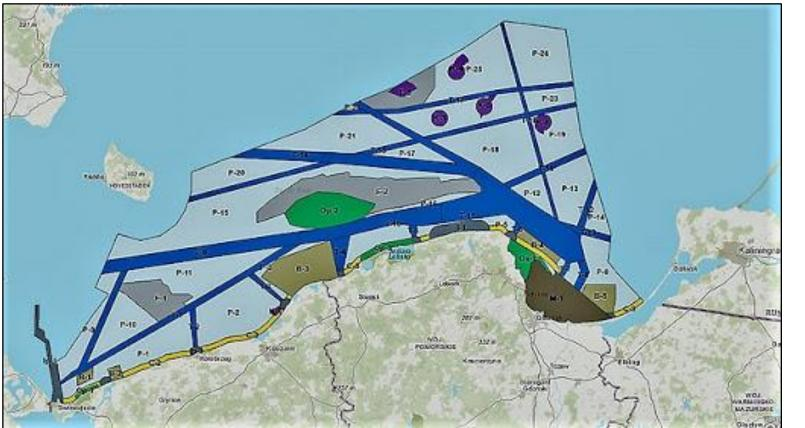
- borders, administrative borders, harbours,
- traffic routes, helcom routes,
- wrecks, navigatinal aids,
- cables, pipes
- environmental prot. data,
- investments ,cadastral data,
- ortophotomaps... etc,
- metadata
- documentation
- measurements

MSDI Workshop No. 8, 24-25th August 2020



## MARINE SPATIAL PLANS

# POLISH WATERS



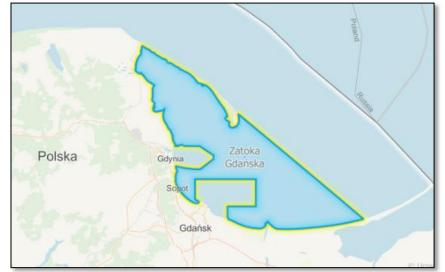


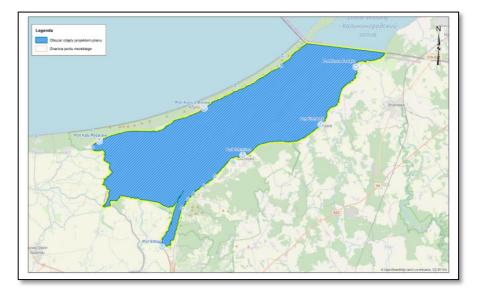
- $\succ$  valid for 10 years,
- defines priority as:
  - transportation,
  - fishery,
  - national defence,
  - environmental protection,
  - renewable energy,
  - exploration and extraction of natural sources



## MARINE SPATIAL PLANS







Szczecin Lagoon




Gulf of Gdańsk

Vistula Lagoon

Plans are implemented by Maritime Office in Gdynia /Szczecin



#### MSDI Workshop No. 8, 24-25th August 2020



# Thank You

